

GGL RESOURCES CORP.

### **TSX-V:GGL**

1. 15

## McConnell A Gold-Copper Project Near Kemess



GGL RESOURCES CORP.

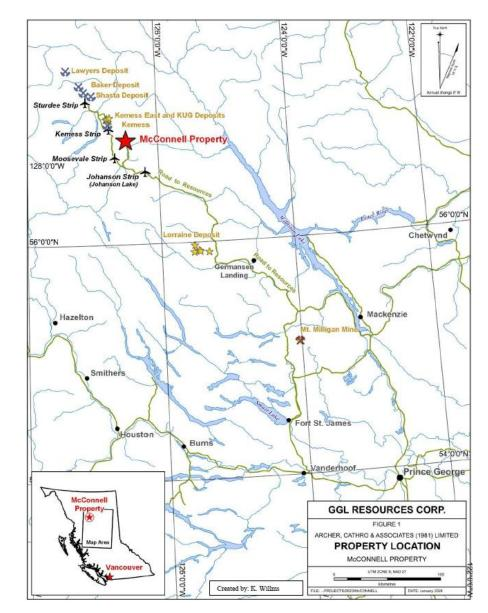
### **Forward Looking Statements**

Certain information regarding the Company contained herein may constitute forward-looking statements within the meaning of applicable securities laws. Forward-looking statements may include estimates, plans, expectations, opinions, forecasts, projections, guidance or other statements that are not statements of fact and are generally, but not always, identified by the words "opportunity", "on the road", "increasing", "confidence", "undervalued", "proposed", "significant", unlocking", "value", "advanced", "prolific", "likely", "possible", "cut-off grades", "noteworthy", "consistent", "suggest", "delineate", "closely resembles", "impediments", "potential", "expansion", "evaluation", "timeline", "development", and similar expressions, or that events or conditions "may", "should", "could", "will" or "probably" occur. Although the Company believes that the expectations reflected in such forward-looking statements are reasonable, it can give no assurance that such expectations will prove to have been correct. The Company cautions that actual performance will be affected by a number of factors, many of which are beyond the Company's control, and that future events and results may vary substantially from what the Company currently foresees. Discussion of the various factors that may affect future results is contained in the Company's Annual Report which is available at www.sedarplus.ca. The Company's forward-looking statements are expressly qualified in their entirety by this cautionary statement.

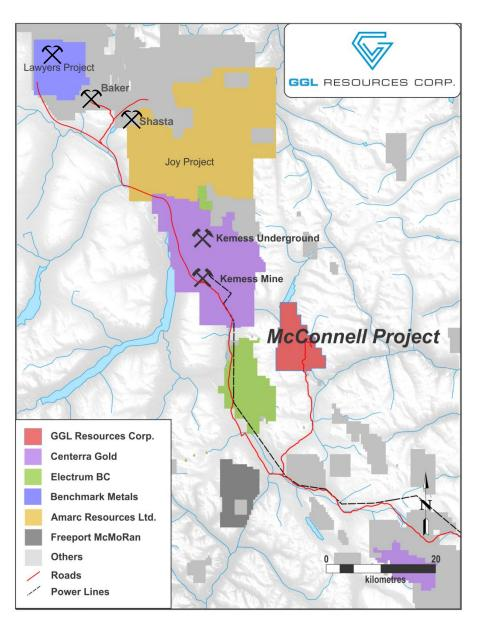
All technical information contained in this corporate presentation has been approved by David Kelsch, P.Geo., President of GGL Resources Corp. and a qualified person for the purposes of National Instrument 43-101.



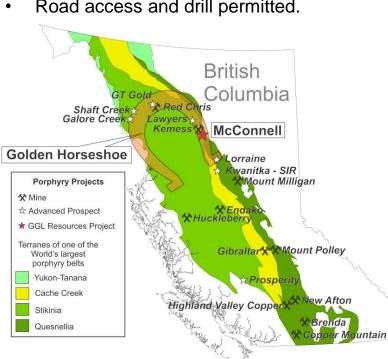
- The McConnell property is located in northern BC.
- 400 km NNW Prince George.
- 5 claims covering 8,700 ha.
- Mineral claims are 100% held by GGL Resources Corp.
- Core areas held by GGL since 1981.
- Access is via Omineca mine road.
- Worked intermittently from 1981 to 2022.



### **McConnell Gold-Copper Project** GGL RESOURCES CORP



- Copper/Gold porphyry zone. ٠
- Shear-hosted gold veins. ٠
- Located in the Golden Horseshoe, centered • 22 km southeast of the past-producing Kemess Copper-Gold Mine.
- On trend with Shasta, Baker and Lawyers • past producers.



Road access and drill permitted.

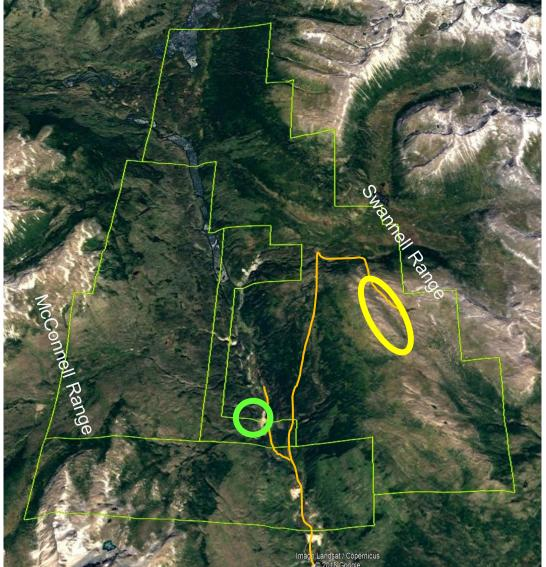


- Omineca mine road lies in the next valley to the west.
- Power transmission line parallels Omineca mine road.
- 25 km access road from Omineca to McConnell.
- Road network on McConnell property to mineralized zones.





- The McConnell property lies between the McConnell Range (west) and Swannell Range (east).
- The Ingenika Fault runs NNW SSE separating the ranges and contains McConnell Creek which drains south from McConnell Lake.
- The gold zone 🔵 lies on an alpine ridge.
- The copper zone lies on the flank and within the valley.
- Placer workings can be seen in the valley from the copper zone heading south.



## McConnell Historic Work Overview

### +\$ 4,000,000 Work to Date (1981 to 2020)

**Ground Geophysics** 

- 1981-89 mag VLF-EM 417 lkm
- 2008 I.P. survey 20 lkm gold
- 2020 I.P. survey 12 lkm copper

### Drilling

- 1958 11 holes
- 1972 2 holes (copper zone)
- 1984-89 70 holes
- 2008 3 holes (1 copper zone)

### Sampling

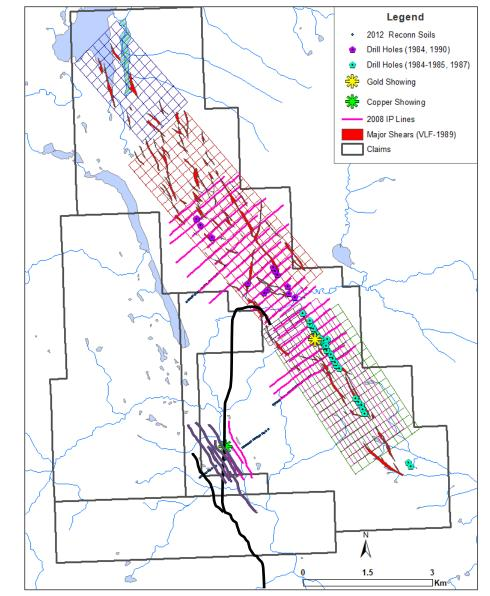
1983 to 2018: +7,000 soil samples

### Trenching

- 1989/90: +840 rock samples
- 2022: 67 rock samples

Satellite structural interpretation and data synthesis: 2018.

Geology and mapping - limited.



# McConnell Results - Copper

- Copper showing discovered in 1966 and received limited work in 70's pre-GGL.
- Historic trenching (1970's) 10.97% Cu, 0.136 oz/T Au and 2.12 oz/T Ag over 12 feet.
- 2008 surface work returned 1 20% Cu 1 – 2 g/t Au over 1 – 7 m.
- 2008 single drill hole returned 5.05m
  0.34% Cu, 126 ppb Au from surface then encountered a fault.



### **Trenching and Surface Sampling**

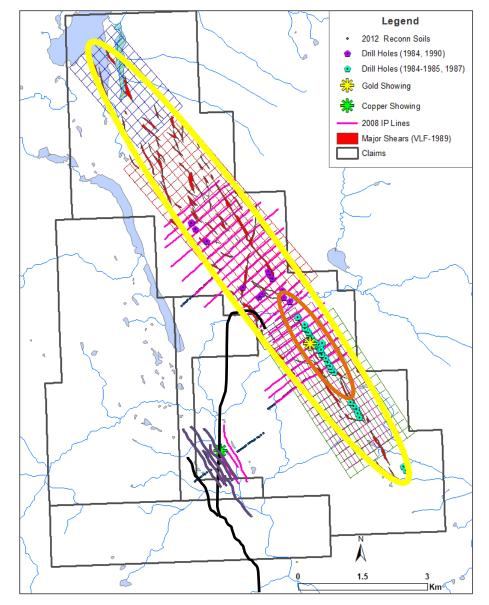
Zone	Year	Width	Cu	Ag	Au
Zone A	1967	20 ft	0.68 %	1.0 opt	
		12 ft	1.95 %	0.2 opt	
	1975	5 ft	2.40 %		
		10 ft	0.94 %		
Zone B	1975	12 ft	10.97 %	2.12 opt	0.13 opt
		15 ft	14.02 %	1.36 opt	0.05 opt
		10 ft	7.60 %	2.90 opt	
		20 ft	2.12 %		
		3 ft	6.60 %	4.6 opt	
Zone C	1991	0.7m	4140 ppm	13 ppm	2277 ppb
Zone D	2008		9.15 %	57 ppm	853 ppb
Zone E	2008		19.28 %	74 ppm	1325 ppb
Snow Slide	2008		4.8 %	37 ppm	695 ppb

- Quartz monzonite and quartz-feldspar porphyry dykes (subvolcanic).
- Veins infilling extension fissures.
- Poorly exposed high-grade mineralization traced over a **600m** then lost under cover.

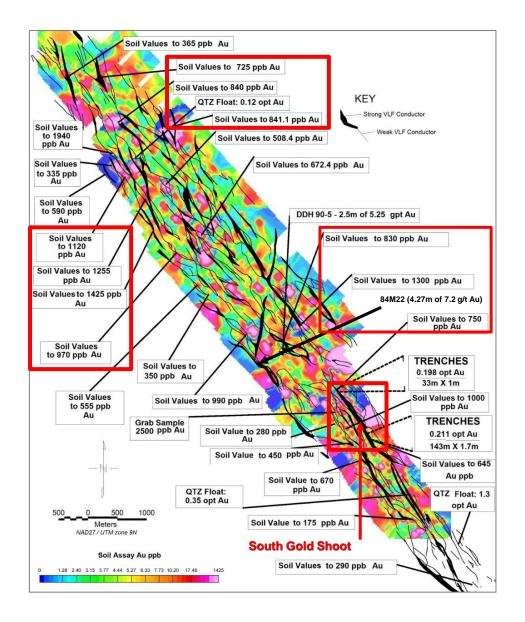


#### **Gold Results Encouraging**

- Majority of the gold exploration was the Company focus 1980's.
- 12 km long ground geophysical VLF-EM signature defining shear hosted gold target.
- Trenching returned 7 8 g/t Au over 2 5m
- Drilling returned 10 15 g/t Au in several 1 meter intervals.
- Most of the drilling and trenching were conducted on the main gold showing hill.
- Significant room for additional evaluation.

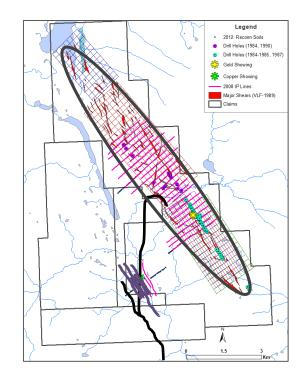


# McConnell Results - Gold Geochem



### **Shear-Hosted Gold Zone**

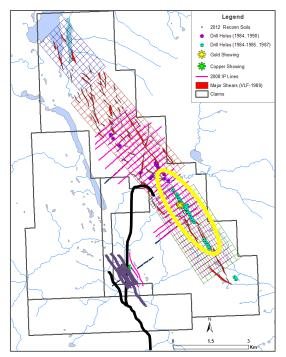
- Traced over 12 kilometers strike.
- Gold in sericite-quartz-carbonate.
- Anomalous gold in soils along shear.
- Gold-in-soil to 2762 ppb Au.





		Hole	Dip	Intercept	Gold	Reference
Year	Sampler or Company	No.		(m)	(g/t)	or comment
1958	Centennial Mines Ltd.	2	-21°	1.52	6.86	Ball (1958)
		3A	-40°	2.44	9.60	
		9	-41°	0.52	24.69	
		10	-45°	3.05	7.89	(sludges)
1984	Lornov Mining Corn	84M09	-45°	1.52	5.62	Sorack (1004)
1984	Lornex Mining Corp	84M09	-40°	4.27	7.20	Serack (1984)
		84M22	-05°	4.27	6.24	(check assay)
		84M22	-65°	0.76	3.50	(CHECK assay)
		84M24	-05 -45°	0.15	6.44	
		0411124	-40	0.15	0.44	
1985	Lornex Mining Corp	85M07	-45°	3.03	3.70	Serack (1985)
		85M09	-45°	1.20	6.38	
		85M10	-43°	1.10	10.29	
		85M16	-65°	0.45	14.81	
		85M16	-65°	2.55	4.33	
1987	Gerle Gold Ltd	87-02	-45°	1.4	3.84	Smitheringale
		87-05	-47°	0.7	4.66	(1988)
		87-06	-44°	1.0	15.57	
		87-07	-54°	0.8	10.63	
		87-10	-45°	1.0	7.71	
		87-10	-45°	1.0	3.87	
		87-11	-60°	1.0	3.98	
		87-12	-43°	1.0	10.97	
		87-13	-49°	1.0	5.25	
1990	Placer Dome Inc	90-05	-45°	2.25	5.25	Deschenes
1330		30-03	-45	LILJ	5.25	(1990)





## McConnell Results - Gold Trenching

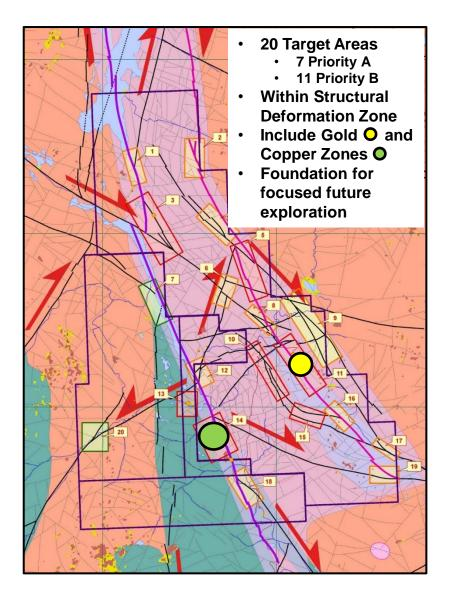
TABLE 2 SUMMARY OF SIGNIFICANT TRENCH ASSAYS							
Trench Length Gold							
Year	Sampler or Company	Number	(m)	(g/t)	Reference		
1947	W. H. White (BCDM)	1	1.6	4.46	White (1948)		
		5	1.8	22.29			
		5	3.3	42.35			
1958	Centennial Mines Ltd.	17	0.9	3.43	Payne (1975)		
		10	5.6	8.23			
		11	11.6	15.77			
		11	7.0	8.91			
		11	2.9	34.29			
1958	Centennial Mines Ltd.	2	0.4	3.43			
		2	0.6	17.83			
		20	4.0	4.46			
		17	0.9	3.43			
		10	7.3	6.51			
		11	1.8	11.31			
		13	0.6	4.11			
		14	0.9	4.11			
4007	BW D' L	07.05	2.4	25.40	D' I I (4000)		
1987	P.W Richardson	87-05	2.4	25.10	Richardson (1988)		
1987	Gerle Gold Ltd.	87-05	2.0	15.98	Smitheringale (1988)		
1307	Gene Gold Ltd.	87-06	4.8	8.16	Sinitieringale (1900)		
		87-07	1.8	7.68			
		87-08	1.6	Z.81			
		87-21	1.3	5.25			
		87-10	0.6	5.90			
		87-11	0.9	4.08			
		87-13	1.9	4.77			
		87-16	1.6	5.76			
		87-18	0.9	11.90			
		87-20	0.9	10.66			
1988	Gerle Gold Ltd.	88-29	2.4	8.34	Smitheringale (1988)		
		88-34	1.0	8.02			
		88-36	1.0	9.46			
		88-39	2.0	4.75			
		88-40	6.2	4.75			
		88-41	0.8	8.09			
Table extracted from a NI 43-101 by Richardson (2007)							





## McConnell - Additional Areas of Interest

- Satellite remote sensing structural interpretation and data synthesis has confirmed the gold and copper zones as high priorities.
- 5 additional high priority areas have been identified using the same criteria.
- 11 second priority areas have been identified.
- Future areas of investigation are spread along the entire property and are coincident with the major geological faults.
- High-resolution heliborne V-TEM survey recommended. Estimated budget \$250,000.





## **Contact Information**

GGL Resources Corp. Suite 510 1100 Melville Street Vancouver, BC Canada V6E 4A6

Telephone: (604) 688-0546 Fax: (604) 608-9887 Email: <u>info@gglresourcescorp.com</u>